

2010 Campus Plan Objectives Support the Strategic Plan

Overall Planning Goals

- Support university needs and priorities
- Focus on quality
- Capitalize on opportunities to reuse existing space
- Maintain and recapture green open spaces
- Organize facilities in a more coherent way
- Open inclusive process



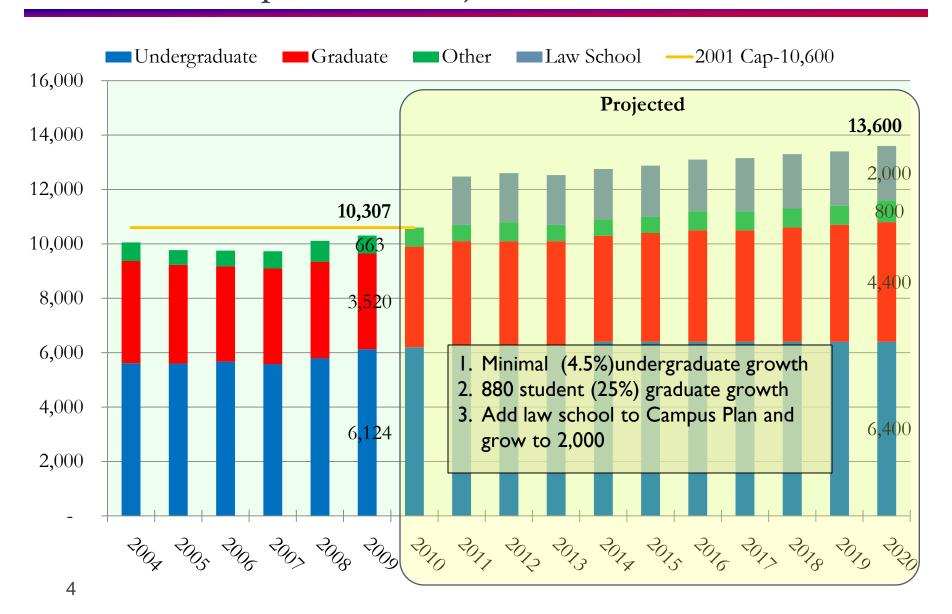
2010 Campus Plan Objectives Support the Strategic Plan

Facilities Priorities to Support Goals

- Undergraduate student housing
- Recreation, dining, activity space
- New law school facility
- Additional faculty offices
- Improved science instruction and research facilities
- Additional athletic facilities
- Admissions Welcome Center
- Alumni Center



Student Population & Projections 2004-2020 w/ Law School



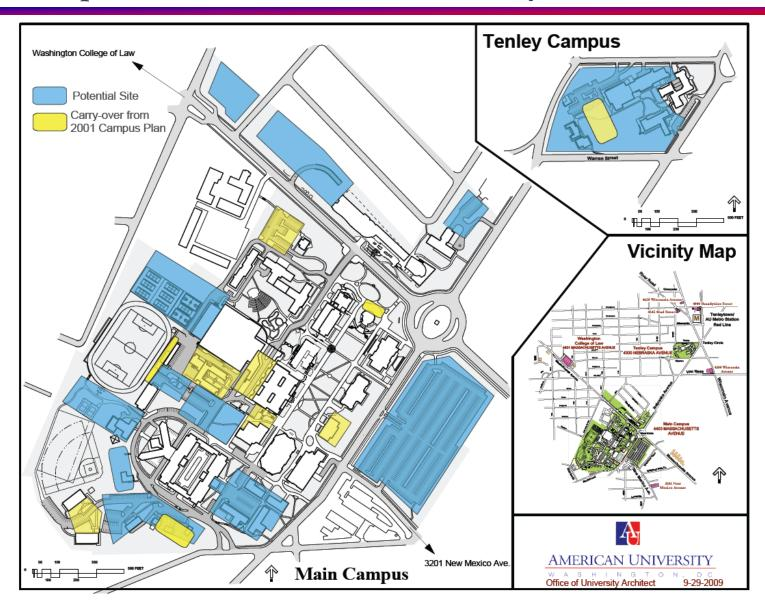


AMERICAN UNIVERSITY Housing Capacity Plan

	Capacity				
	Design 3,533		Actual		
Fall 2010 Capacity				4,083	
Discontiued Beds					
Reduce Triples			(300)		Goal
Discontinue Berkshire			(200)		Moderniz
Discontinue Tenley	(497)		(497)		housing
Discontinue Roper/Clark	(116)	(613)	(116)	(1,113)	Bring
New Beds					J
Nebraska Hall Addition	120		120		undergra
East Campus	860		860		back to
South Halls	670		670		campus
Clark Site	370	2,020	370	2,020	Open Tel tellewise
Net New Beds		1,407		907	to law sc
2011 Campus Plan Capacity		4,940		4,990	
Use of New Housing					
2010 Capacity		3,533		4,083	
Relocate Existing Students-Triples/Berks		500			
Accommodate Undergraduate Growth		150		150	
Attract Off-Campus Undergraduates		757		757	
2011 Campus Plan Capacity		4,940		4,990	

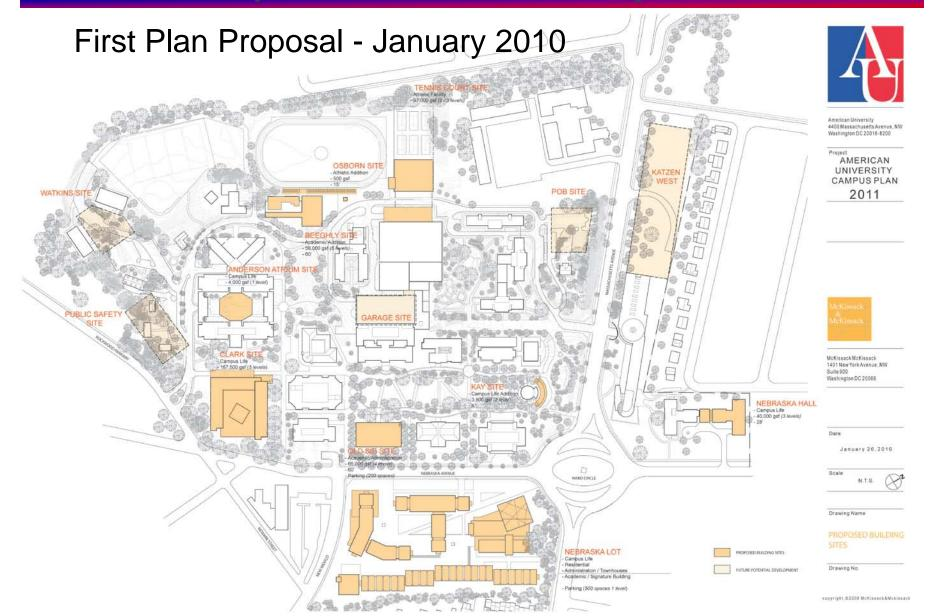


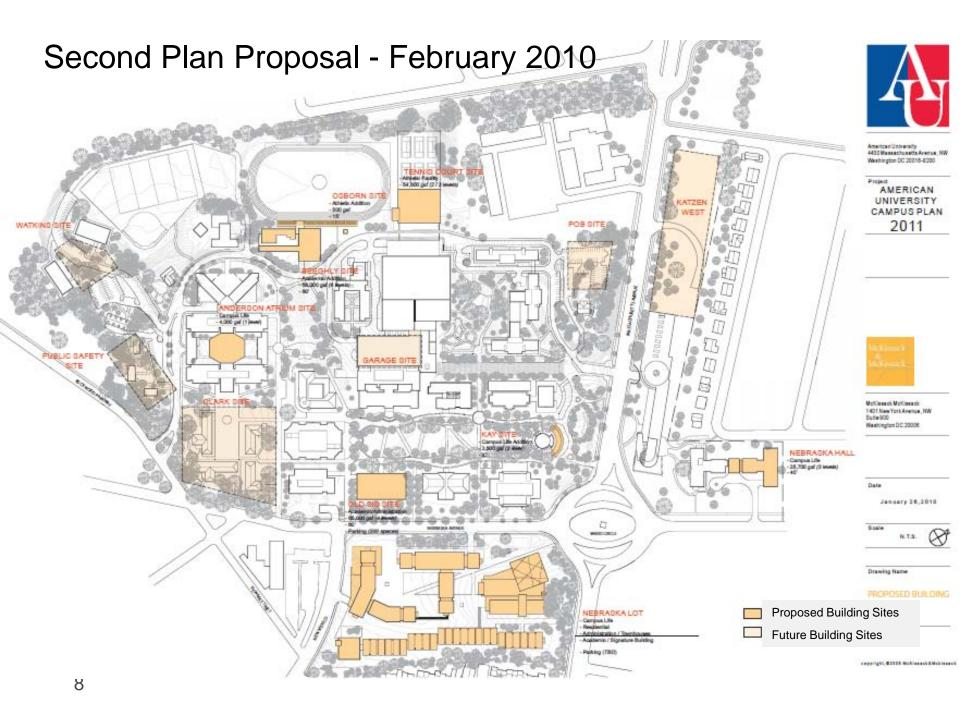
Campus Plan - Potential Site Inventory

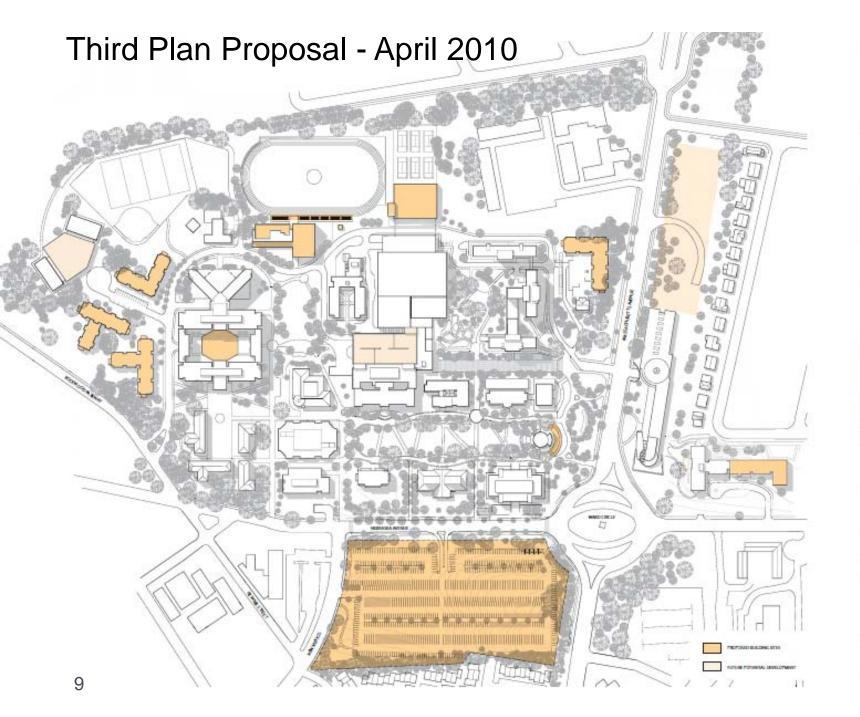




Preliminary Site Selection - Main Campus - For Discussion









American University 4400 Massachusetts Avenue, NW Weshington DC 20015-8200

AMERICAN UNIVERSITY CAMPUS PLAN 2011



McKlessick McKlessick 1401 New York America, NW Suite 900 Washington DC 20008

April 20,2010

Stale

N.T.S.

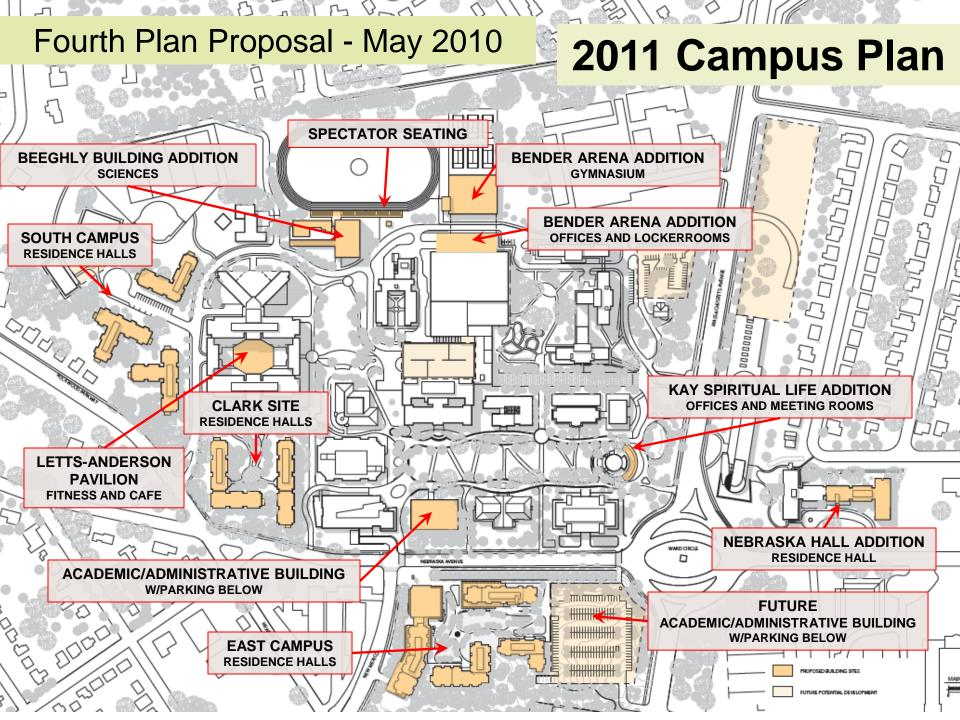
Drawing Name

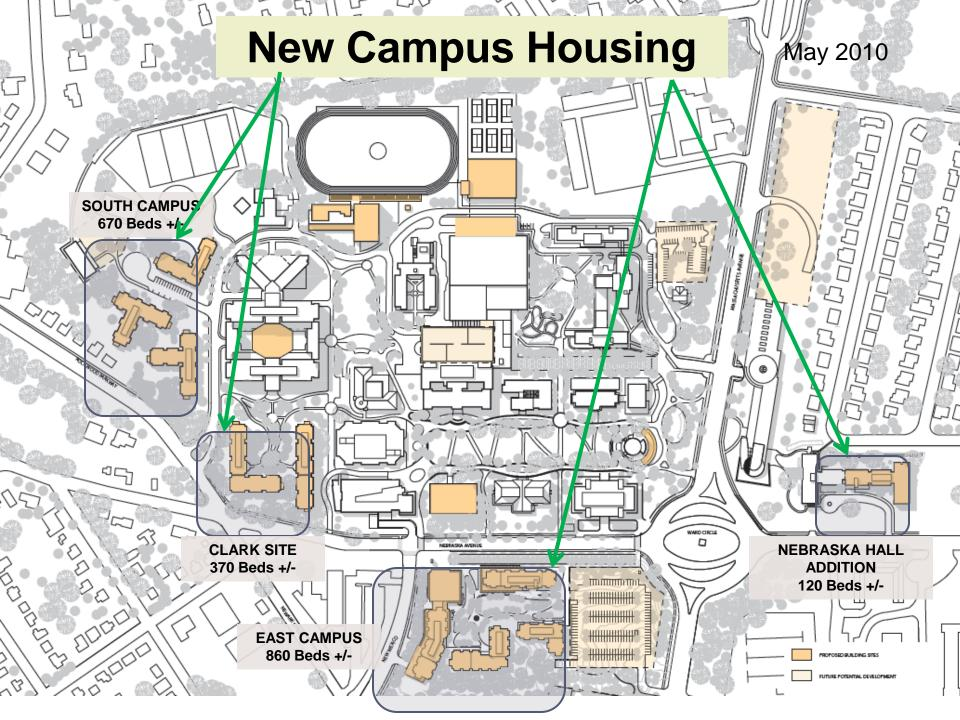
ROPOSED BUILDING

Drawing No.

1.9

CHARTS NOT WATER AND THE PARTY OF THE PARTY





Potential Housing Sites West of Nebraska Avenue

- 1. Public Safety Added to Plan
- 2. Child Development Center Added to Plan
- 3. Beeghly Needed for science expansion
- McKinley west Needed to preserve open space in dense part of campus
- Asbury Not available for many years, due to current use – Constrained site
- 6. Clark Added to Plan
- 7. Tennis Court Needed for athletics expansion
- 8. POB Preserved for future expansion or open space



- ▶ AU generated traffic is trending down
- Changes in traffic generated by Campus Plan are slight
- ▶ These impacts can be minimized through:
 - Channelizing pedestrians to signalized crosswalks
 - Employing signal timings that separate pedestrians and vehicles
- "Big Ideas" to change Ward Circle could improve conditions even further
 - Changes would come about through joint planning effort
 - Campus Plan to include recommendations for short-term ideas



- Development of AU's East Campus will not create negative impacts to vehicle traffic in the surrounding area
- This is due to existing and proposed signal timings at existing intersections
 - Signal at New Mexico has a right-turn arrow from New Mexico to Nebraska, and a left-turn arrow from Nebraska to New Mexico
 - DDOT and AU discussing adding a right-turn arrow to the signal from Ward Circle to Nebraska Ave
- These pedestrian phases at the signals allow for minimal vehicular impact as a result of the increase in pedestrian activity that will occur due to the development of the East Campus



