

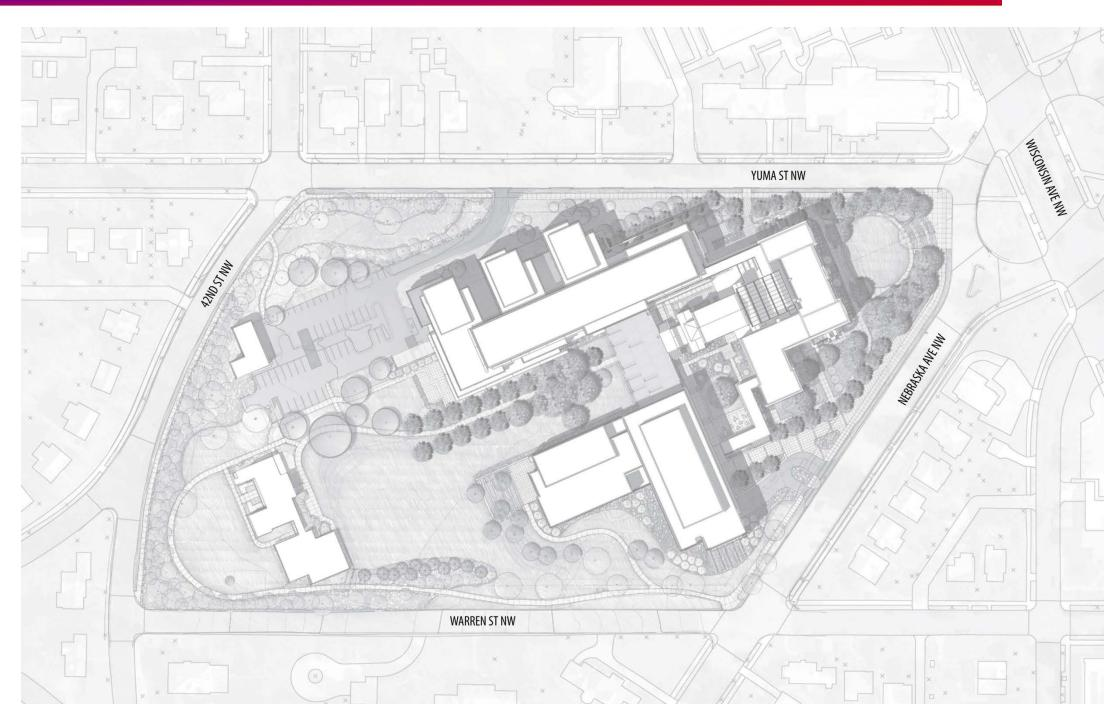
### **Revisions since May 2011:**

Reconfiguration of Yuma Street addition

- Scale
- Prominence of Yuma entry

Maintenance of open access to central space from Yuma

Development of accessible front lawn and public space on Tenley Circle





## AMERICAN UNIVERSITY Tenley Campus Preliminary Landscape Plan



### A

### AMERICAN UNIVERSITY

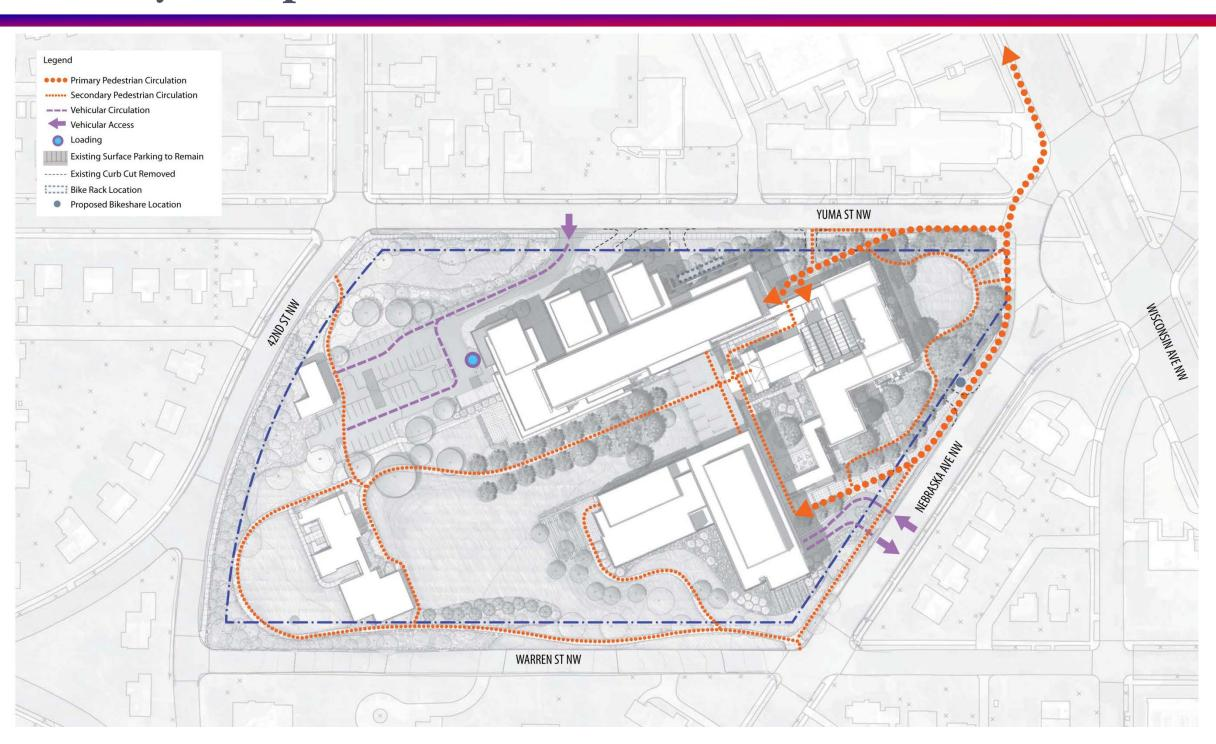
### Tenley Campus Tree Preservation Plan





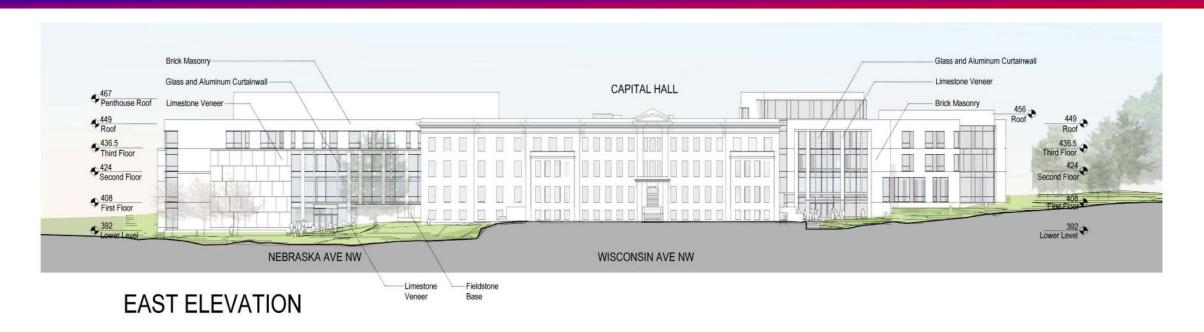
### AMERICAN UNIVERSITY

### Tenley Campus Pedestrian and Vehicular Circulation





### AMERICAN UNIVERSITY Tenley Campus Building Elevations





NORTH ELEVATION



### AMERICAN UNIVERSITY Tenley Campus Building Elevations



### **SOUTH ELEVATION - COURTYARD**



**NORTH ELEVATION - COURTYARD** 



# AMERICAN UNIVERSITY Tenley Campus Aerial





## AMERICAN UNIVERSITY Tenley Campus View from Tenley Circle






# AMERICAN UNIVERSITY Tenley Campus Yuma Entry View





## AMERICAN UNIVERSITY Tenley Campus Yuma Street View





## AMERICAN UNIVERSITY Tenley Campus Nebraska Entry View





## AMERICAN UNIVERSITY Tenley Campus Courtyard View



